

Site Record Form

NZAA SITE NUMBER: K31/99

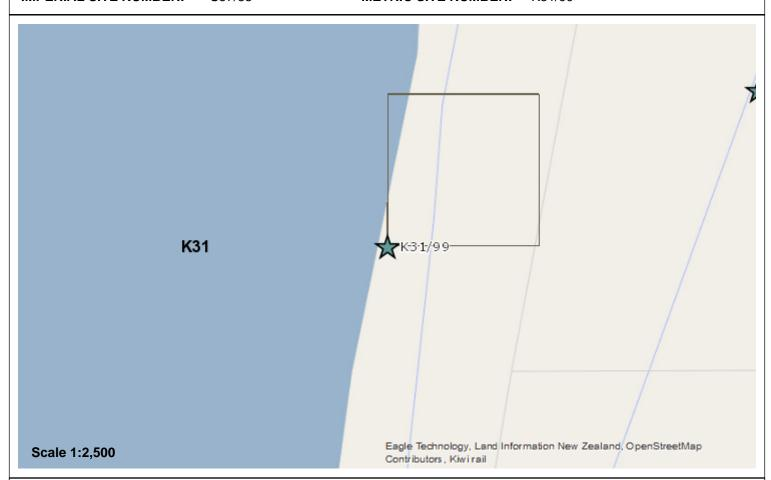
SITE TYPE: Mining - gold

SITE NAME(s): N/A

DATE RECORDED:

SITE COORDINATES (NZTM) Easting: 1460946 Northing: 5328057 Source: CINZAS

IMPERIAL SITE NUMBER: \$37/88 METRIC SITE NUMBER: K31/99



Finding aids to the location of the site

Used the location details from the original Site Record Form to relocate the site.

Brief description

Depressions - possible prospectors' pits

Recorded features

Depression

Other sites associated with this site

SITE RECORD HISTORY

NZAA SITE NUMBER: K31/99

Site description

Updated 02/10/2021 (Field visit), submitted by samkurmann, visited 21/09/2021 by Sheelagh Conran Grid reference (E1460946 / N5328057)

A curvilinear depression was identified at this location. It measured approximately 37 m long (E-W) and 1 m wide. It met another 1 m wide depression that measured approximately 19 m long (N-S). The depression measured between 0.35 m -0.25 m deep.

Condition of the site

Updated 02/10/2021 (Field visit), submitted by samkurmann, visited 21/09/2021 by Sheelagh Conran

It is located in a grassy field that is undulating and prone to flooding. It is sometimes used by cattle and has probably been subjected to farming activities. the condition of the site will have been affected by these activities.

Statement of condition

Updated: 23/11/2021 - Fair - Some intact features, but others may be unclear or damaged

Current land use:

Updated: 23/11/2021 - Grazing

Threats:

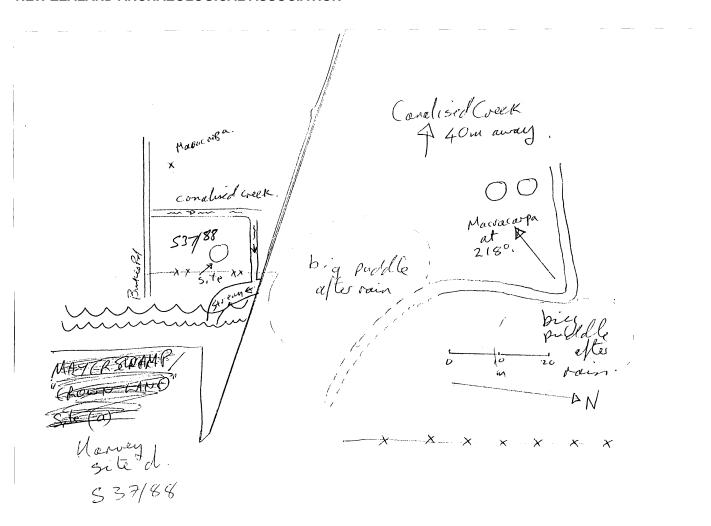
Updated: 23/11/2021 - Farming practices

SITE RECORD INVENTORY

NZAA SITE NUMBER: K31/99

Supporting documentation held in ArchSite


NEW ZEALAND ARCHAEOLOGICAL ASSOCIATION	NZAA NZMS 1 SITE NUMBER \$37/88	
SITE RECORD FORM (NZMS1)	DATE VISITED AUG 1990 SITE TYPE ALLUVIAL GOLD WORKINGS	
NZMS 1 map number S37 NZMS 1 map name Punakaiki NZMS 1 map edition 2nd	SITE NAME: MAORI OTHER	
Grid Reference Easting 4 8 3 4	O,O Northing 7 2 0 0 0,O,	
1. Aids to relocation of site (attach a sketch map) Location: to south of end of Burkes Rd, in re-entrant between canalised creek and stream. Junction of features c 30 to east of fence beside		
State of site and possible future damage In pasture.		
c25m long. Two depressions, both about		
4. Owner Harvey Address Barrytown	Tenant/Manager Address	
5. Nature of information (hearsay, brief or extended visit, etc.	/ Field Trip	
Photographs (reference numbers, and where they are held)		
Aerial photographs (reference numbers, and clarity of site)		
6. Reported by Reg Nichol Address C/- DOC HOKITIKA	Filekeeper Date MANA 14(17)90	
7. Key words		
Beach lead workings.		
 New Zealand Register of Archaeological Sites (for office use NZHPT Site Field Code 	? <i>)</i>	
C T Type of site 3 3	Present condition and future danger of destruction	
C D Local environment today	Security code	
AC Land classification 5 L	Local body	



Printed by: aimeefoster

1225

S37/88



E-W depression looking E



Depression looking South





Site Record Form

NZAA SITE NUMBER: K31/101

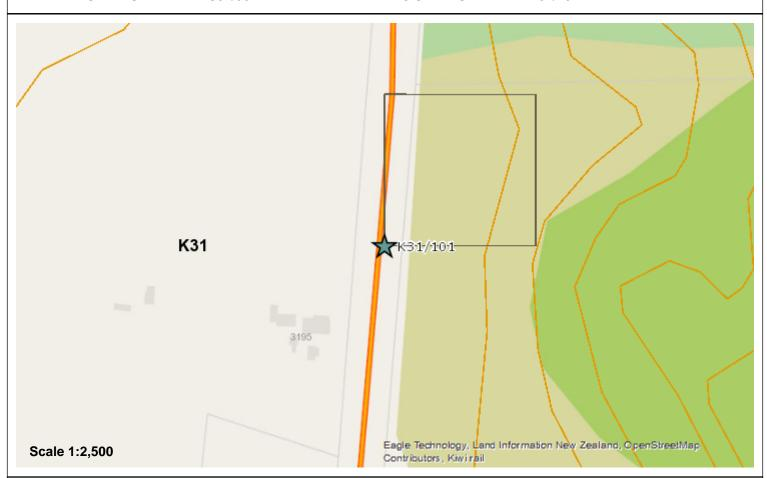
SITE TYPE: Historic - domestic

SITE NAME(s):

DATE RECORDED:

SITE COORDINATES (NZTM) Easting: 1462246 Northing: 5325758 Source: CINZAS

IMPERIAL SITE NUMBER: \$37/90 METRIC SITE NUMBER: K31/101



Finding aids to the location of the site

Brief description

HUT SITES

Recorded features

Hut floor/ site

Other sites associated with this site

SITE RECORD HISTORY	NZAA SITE NUMBER: K31/101
Site description	
Condition of the site	
Statement of condition	
Current land use:	
Threats:	


SITE RECORD INVENTORY

NZAA SITE NUMBER: K31/101

Supporting documentation held in ArchSite

	,	
NEW ZEALAND ARCHAEOLOGICAL ASSOCIATION SITE RECORD FORM (NZMS1) NZMS 1 map number S37	NZAA NZMS 1 SITE NUMBER \$37/90 DATE VISITED AUG 1990 SITE TYPE HUT SITES SITE NAME: MAORI	
NZMS 1 map name Punakaiki NZMS 1 map edition 2nd	OTHER	
Grid Reference Easting 4 8 4 7	O,O. Northing 7 1 7 5 0,O.	
1. Aids to relocation of site (attach a sketch map) Location: immediately to west of main road, a few metres to north of driveway to north of house.		
State of site and possible future damage		
No above ground features except for arum lilies in lawn/pasture. Condition: no trace of structures above ground, but sub-surface deposits presumably still present and intact.		
 Description of site (Supply full details, history, local enviror include a summary here) 	innerit, reservices, sketches, etc. If extra sheets are attached,	
Barrytown Report Langridge Property Site (a) Hut sites (2) Old miners huts used to exist on the property, thought these are now marked only by patches of arum lilies.		
4. Owner Langridge Address Barrytown	Tenant/Manager Address	
5. Nature of information (hearsay, brief or extended visit, etc.	/ Field trip	
Photographs (reference numbers, and where they are held).		
Photographs (reference numbers, and where they are held) Aerial photographs (reference numbers, and clarity of site)		
6. Reported by Reg Nichol Address C/- DOC HOKITIKA	Filekeeper Date IAAA 14/12/40	
7. Key words		
Hut sites		
New Zealand Register of Archaeological Sites <i>(for office use)</i> NZHPT Site Field Code		
F 5 Type of site C D Local environment today A C Land classification S B	Present condition and future danger of destruction Security code Local body	

637/90





Site Record Form

NZAA SITE NUMBER: K31/169

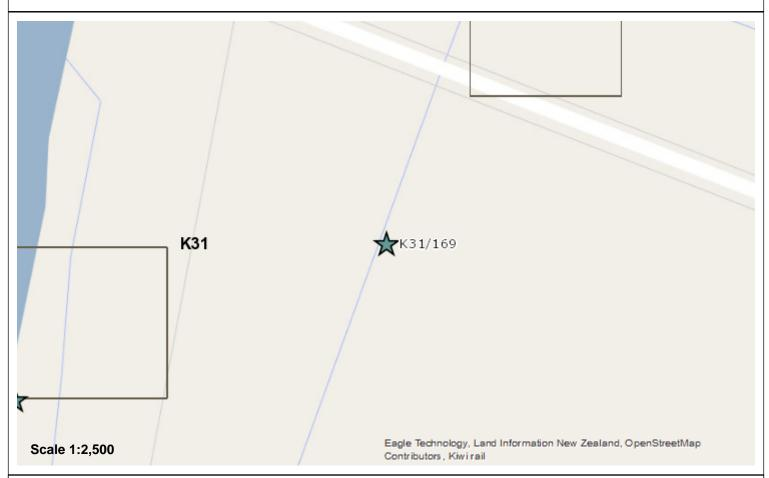
SITE TYPE: Mining - gold

SITE NAME(s): N/A

DATE RECORDED:

SITE COORDINATES (NZTM) Easting: 1461191 Northing: 5328160 Source: Handheld GPS

IMPERIAL SITE NUMBER: METRIC SITE NUMBER: K31/169



Finding aids to the location of the site

Identified during a site visit of the area.

Brief description

Building remains

Recorded features

Building foundations (unspecified)

Other sites associated with this site

SITE RECORD HISTORY

NZAA SITE NUMBER: K31/169

Site description

Updated 02/10/2021 (Field visit), submitted by samkurmann, visited 21/09/2021 by Sheelagh Conran Grid reference (E1461191 / N5328160)

Possible gold mining site. Located approximately 30 m south of Burke Road and alongside the drainage channel to the west. It measures approximately 80 m (N-S) and 7m wide and is made up of metal, concrete and wood industrial debris that is strewn throughout this area.

Condition of the site

Updated 02/10/2021 (Field visit), submitted by samkurmann, visited 21/09/2021 by Sheelagh Conran

Made up of debris - concrete, iron and wood.

Statement of condition

Updated: 07/10/2021 - Destroyed - Evidence must be providedThe site is made up of up of metal, concrete and wood industrial debris that is strewn along the drainage channel. It is possible that it may represent a site that has been destroyed close by, and the remnants have been moved to this location. A 1950's aerial photograph shows a building (possible farm buildings) to the north of the site close to Burke Road. It is possible that this material is from when these buildings were demolished, and the material was

Current land use:

Updated: 07/10/2021 - Grazing

Threats:

Updated: 07/10/2021 - Farming practices

SITE RECORD INVENTORY	NZAA SITE NUMBER: K31/169

Supporting documentation held in ArchSite